

# DARE.



## ## YANBU > YANBU



#### **## STAGE INFO**

#### **DSS** Fuel #1

#### *Common route #1 Service crew / Race*

Liaison A: Competitors Roadbook  $\rightarrow$  PKO – PK17 / Service crew roadbook  $\rightarrow$  PKO – PK16

*Common route #2 Service crew / Race* 

Liaison B : Competitors roadbook → PKO – PK98 / Service crew roadbook → PK101 – PK198

#### ## GENERAL DESCRIPTION

DSS - K149: Fast tracks in sandy canyons, with small stony passes to

go from one canyon to another.

- K149 - K155: Winding off-piste tracks, camel grass

K155 - K160 : Fast tracks with many changes of direction

- K160 - ASS : Very fast track next to the sea

## ## DETAILED DESCRIPTION

- PKO The special starts on fast gravel tracks in wide mountain canyons.
- *PK14 The valleys are smaller, with winding, tight passages on small mountain crests.*
- *PK19 Change of pace, the valleys are much faster and flatter.*
- *PK33 CP1, then fast gravel and sandy tracks in wide valleys.*
- *PK56 The pace drops a little, the canyons are tighter, the terrain is gravelly and sandy.*
- *PK72 The pace picks up again, the tracks are faster, in wide valleys, navigation is difficult.*
- *PK92 Large sandy river with vegetation, in some areas the track is barely visible, it is essential to follow the caps*
- *PK95 Zone of canyons with gravel tracks, the terrain becomes sandy, the pace is high*
- *PK107 Zone of small gravel canyons, navigation is not too difficult*
- PK129 CP2 then small canyons, gravel terrain, the pace is high
- PK147 CP3, then a large gravel canyon, the pace is getting fast
- PK150 Off-piste on a long bumpy plateau with vegetation
- PK155 CP4, then lots of parallel secondary tracks, navigation is difficult
- PK160 WRC-type main track, parallel to the sea, very nice spot
- *PK174 ASS*

#### # POINTS DE VIGILANCE 🛆

- Bad Trial → K45,93 K46,05 K46 au K58 K93,38 K107,70 K121,59
- Hidden stones → Stay on the tracks
- K48.62  $\rightarrow$  Two red stakes to mark a large rock between the tracks
- Camps over the first 150 km
- Track by the sea  $\rightarrow$  very fast, beware of a few bends on sight / possible presence of public

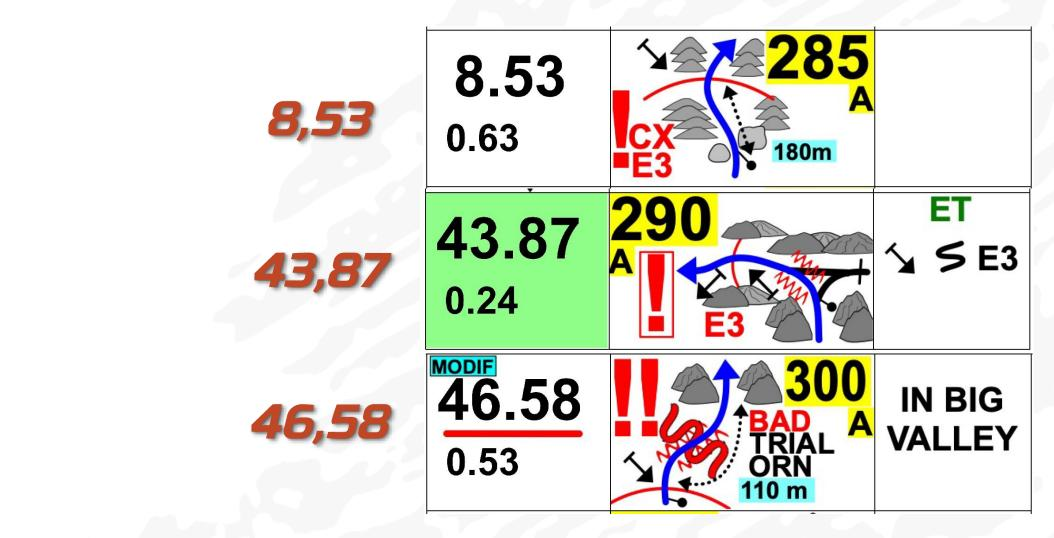
#### **# COMPLICATED ROADBOOK NOTES**



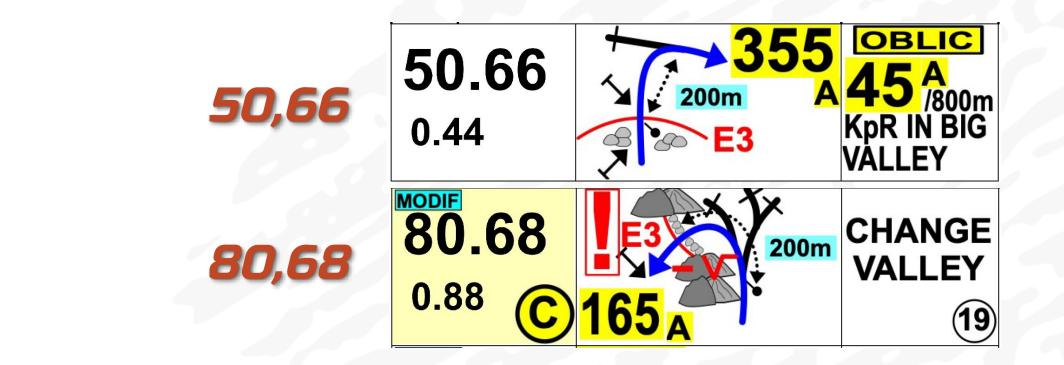
8,53/43,87/46,58/50,66/80,68



#### **# COMPLICATED ROADBOOK NOTES**



#### **# COMPLICATED ROADBOOK NOTES**



### ## PODIUM - INFO

- → TC Stop, interview area and regrouping area
  - → TC Regrouping first FIM: 11:00
  - → TC Regrouping first FIA: 12:30
- → Vehicles equipment removal: at your arrival in the

bivouac, after the road section TC and before the podium

- → 2 options :
  - → Dakar Experience arche for the non-finisher
  - → Finisher podium



#### # PODIUM - INFOS

- → Finisher ceremony : 09:30 19:30
  - → 09:30 12:00: Dakar Classic
  - → 12:30: Riders
  - → 14:30: FIA
  - → 18:30: Mission 1000
  - → 19:20: Emilie Poucan award ceremony on the podium
- → Service crew authorised to go on the podium
- → Parc Fermé after the pass on the podium



#### ## PODIUM - INFOS

- W2RC ceremony: 20:15 20:45
  - → FIM Rally-Raid World Cup Quad
  - → FIM Rally-Raid World Cup Rally2
  - → FIM Rally-Raid World Championship RallyGP
  - → FIM Rally-Raid World Championship Manufacturer
  - → FIA Rally-Raid Championship SSV
  - → FIA Rally-Raid Championship Challenger
  - → FIA World Rally-Raid Championship
  - → FIA World Rally-Raid Championship Manufacturer
- Only the winner on stage, no vehicle, no team

DAKAI



#### **## PODIUM - INFOS**


- Prime Time: 21:00 23:00
  - → Dakar Classic: 3 first, no team representative
  - → Original By Motul: 3 first, no team representative
  - Quad: 3 first, no team representative
  - → FIM Rally 2: 3 first, 1 representative per Team
  - → FIA Truck: 3 first, 1 representative per Team
  - → FIA SSV: 3 first, 1 representative per Team
  - → FIA Challenger: 3 first, 1 representative per Team
  - → FIM Overall Classification: 3 first, 1 representative per Team, vehicles of the 3 first
  - → FIA Overall Classification: 3 first, 1 representative per Team, vehicle of the winner

#### # PORT - INFOS

→ Roadbook to go to the port available at the competitors' \[ ]

service tent + on Sportity

- → Port opening hours:
  - → 19/01:12:00 00:00
  - → 20/01:08:00 18:00
- → Place : King Fahd Industrial Yanbu Port :
  - → GPS point : 23 58.486'N 38 12.355'E
- Driver : printed copy of your VISA to access the port



#### **## SHUTTLES**

- → Shuttles Port → Yanbu city center / Bivouac on 19/01
  - → Port > Yanbu Historic Area : from 12:00 to 00:00 every 30 minutes (except at 16:00 and 20:00, meals/pray)
  - → Port > Bivouac : from 12:00 to 00h00 every 30 minutes (except at 16:00 and 20:00, meals/pray)
  - → Bivouac > Yanbu Historic Area : from 12h00 to 00h00 every30 minutes (except at 16:00 and 20:00, meals/pray)
- → Shuttles Port → Yanbu city center / Bivouac on 20/01
  - → Port > Yanbu Historic Area : from 8:00 to 18:30 every hour (except at 16:00 and 20:00, meals/pray)
  - → Port > Yanbu Airport : from 8:00 to 18:30 every hour (except at 16:00 and 20:00, meals/pray)
  - → Bivouac > Yanbu Airport : from 4:00am to 17:00 every hour (except at 16:00 and 20:00, meals/pray)

#### **## SHUTTLES**



# **THANK YOU**

## aramco







الاتحاد السعودي للسيارات والدراجات النارية Saudi Automobile & Motorcycle Federation AQUAFINA

**ALWAYS FOR YOU** 

**BFGoodrich** 



